

52°North' OX-Framework

INTERGEO 2006 Arne Bröring



OX-Framework

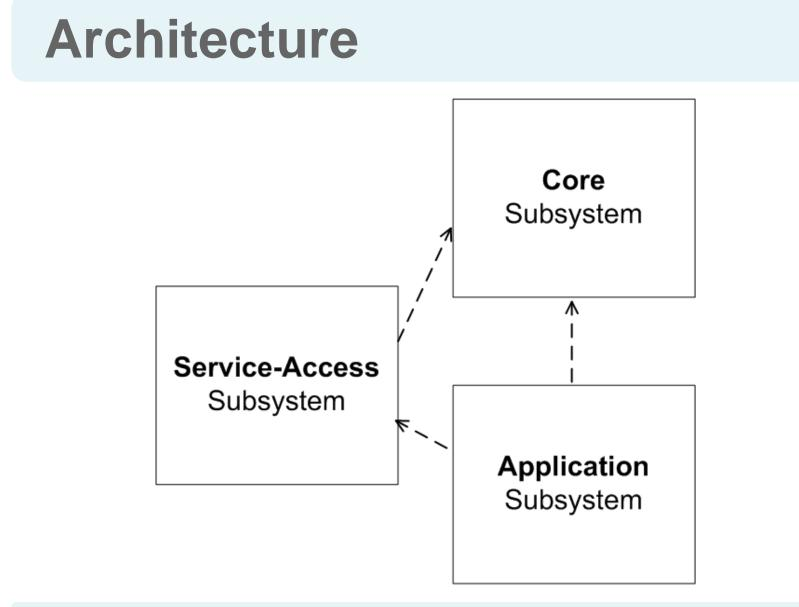
- = OGC Web Service Access Framework
- Software-Framework that enables:
 - Access to OWS
 - Integration of provided data
 - Visualization of geodata



OX-Framework

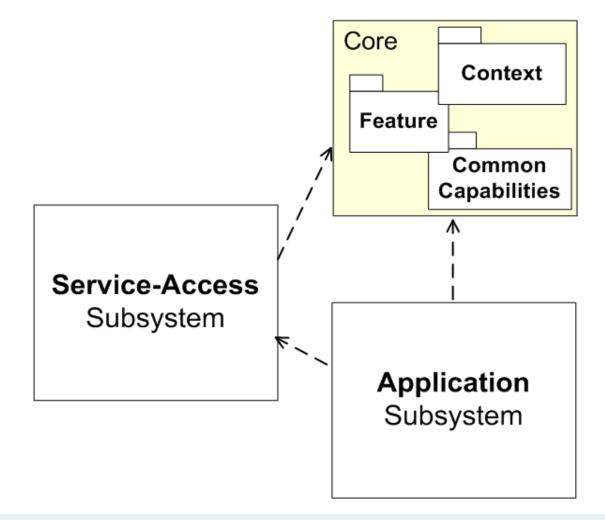
- Addresses developers
 - customizable and extendable system of cooperating classes
 - reusable design
 - applicable for *client* and *server* applications
- Primary objective:
 - architecture has to be so much *flexible* and *extendable* that *all* kinds of OGC Web Services can be accessed
 - queried data can be visualized and processed





Intergeo 2006: SWE





Intergeo 2006: SWE



1. Common Capabilities Model

-uses the OWS Common Specification

- defines main parts of *content* & *structure* of Capabilities document
- already referenced by WMS, WCS, SOS ...

➔ unmarshal capabilities of various service types



2. Feature Model

-uses OGC Abstract Topic 5 and GML

-allows feature schemas of arbitrary complexity

-received features can be unmarshalled into these classes



3. Context Model

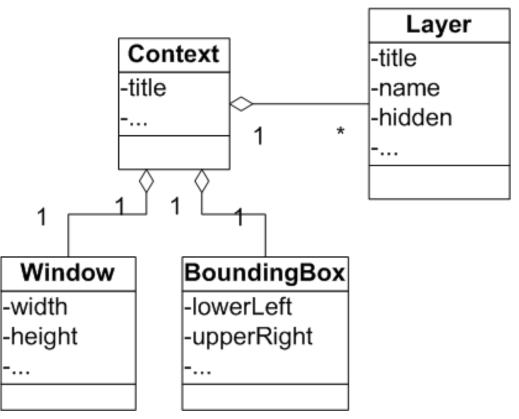
-implements the Web Map Context Specification

-manages the *current state* (\rightarrow "Context") of an application

-enables *persistence*- and *exchange*-functionality

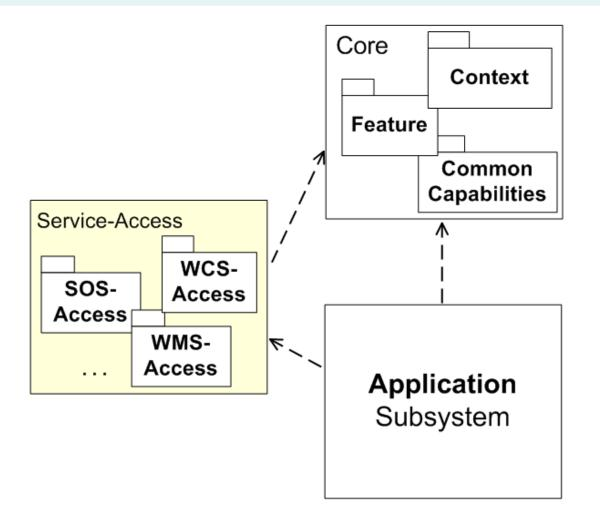


3. Context Model



Intergeo 2006: SWE

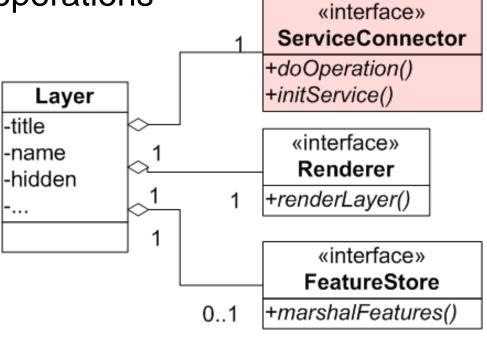




Intergeo 2006: SWE



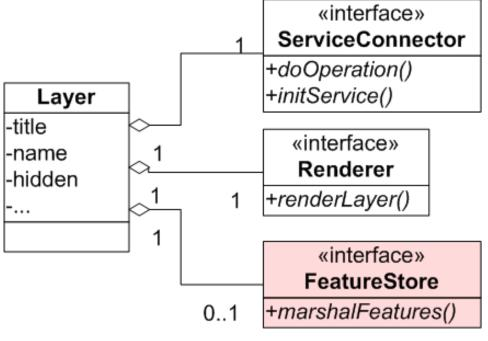
- 1. Service-Connector
 - initializes Common Capabilities Model
 - executes service operations



Intergeo 2006: SWE

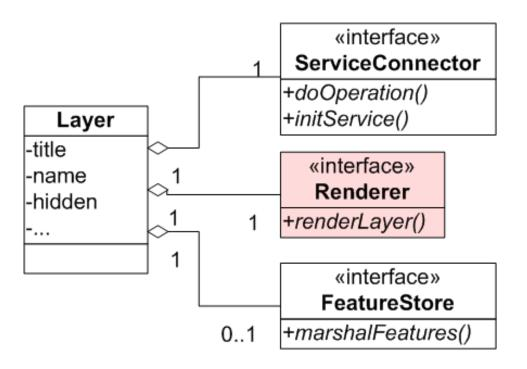


- 2. Feature-Store
 - marshals received features into the *Feature Model*



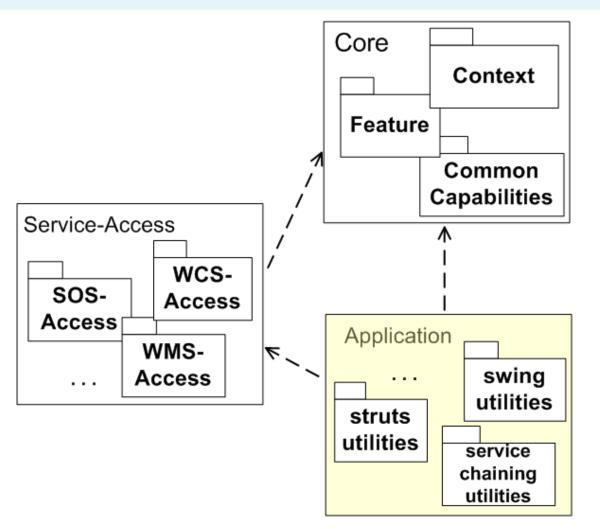


- 3. Renderer
 - converts data to graphical representation





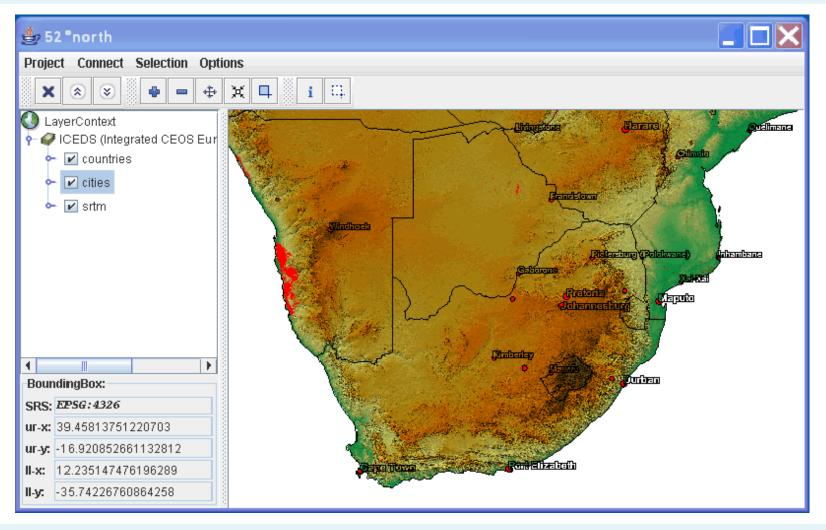
Application Subsystem





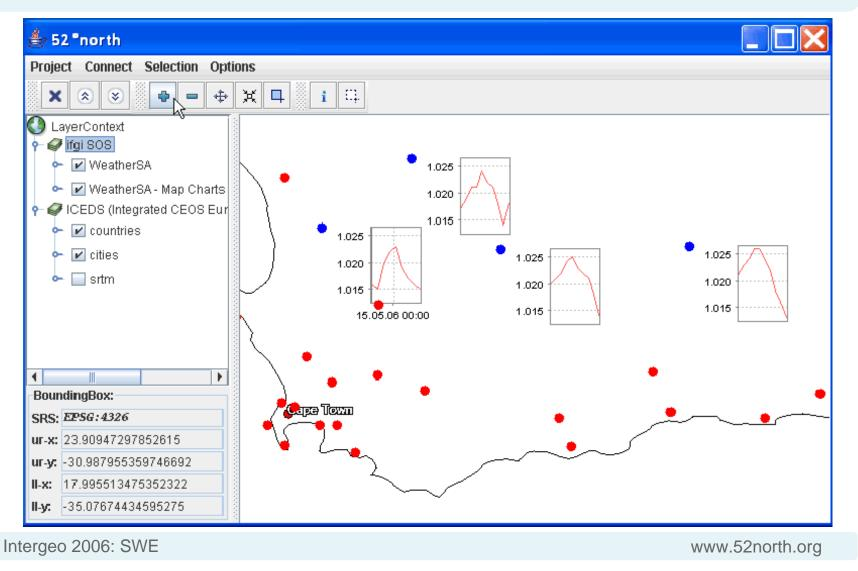
- based upon the OX-Framework
- enables access to: SOS, WMS, WCS
- Visualization of O&M-encoded sensordata



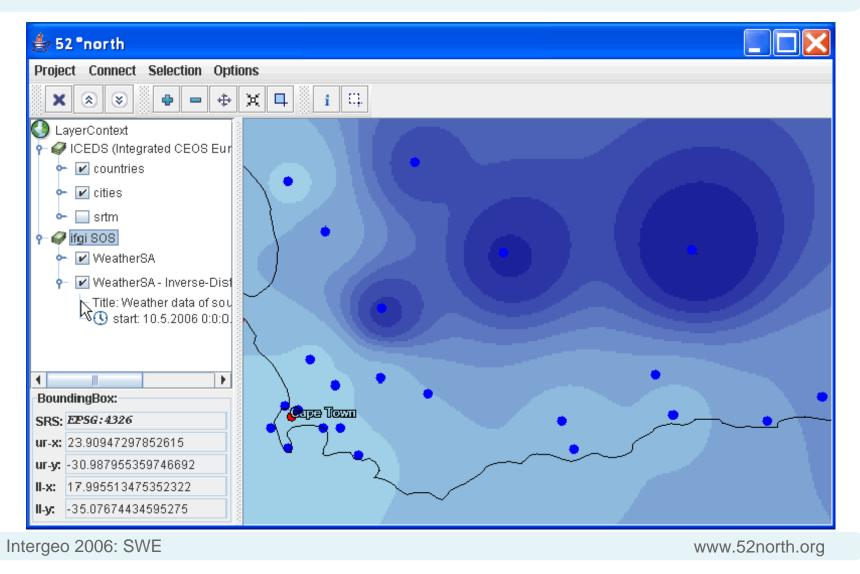


Intergeo 2006: SWE

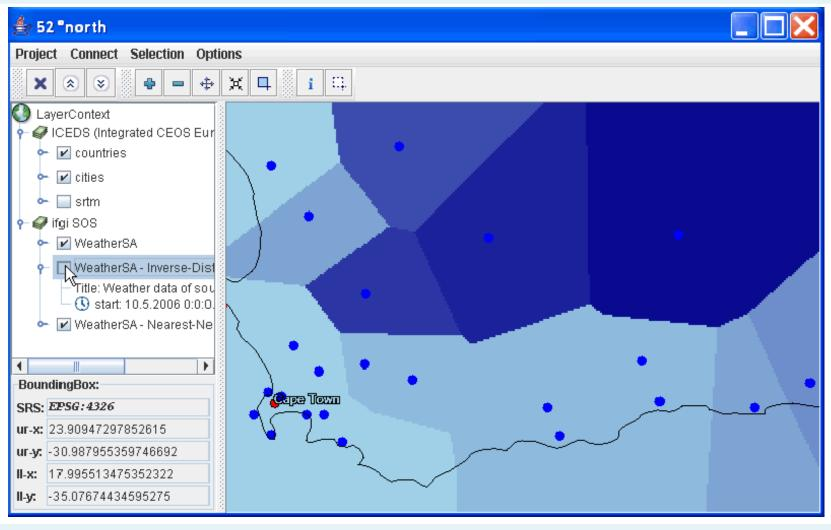






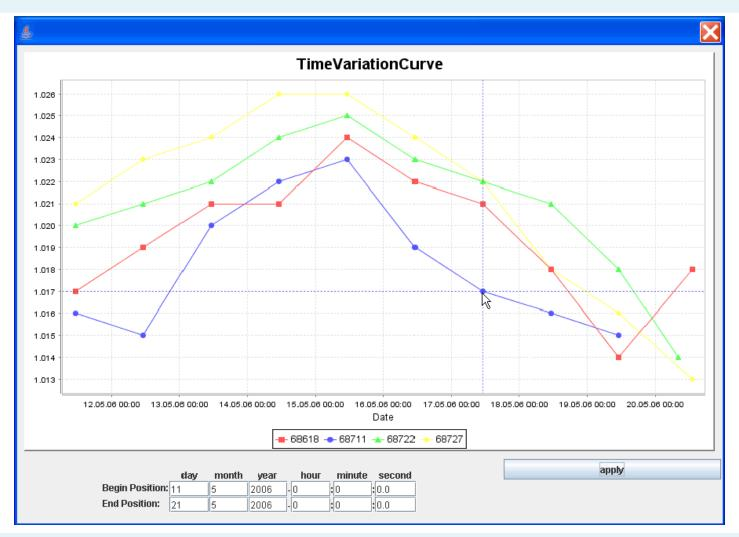






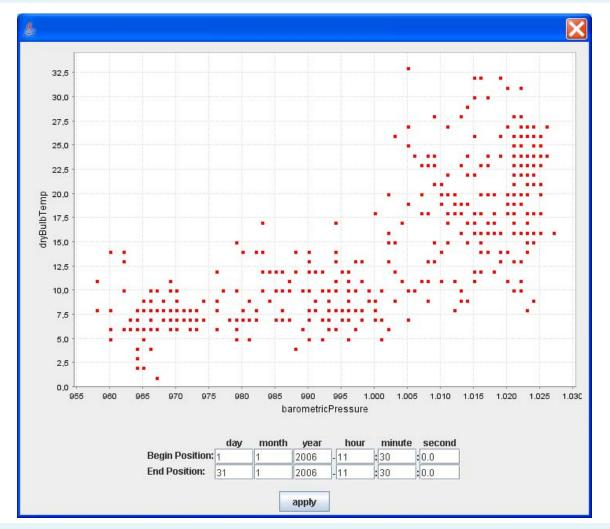
Intergeo 2006: SWE





Intergeo 2006: SWE





Intergeo 2006: SWE